

Critical Areas Checklist

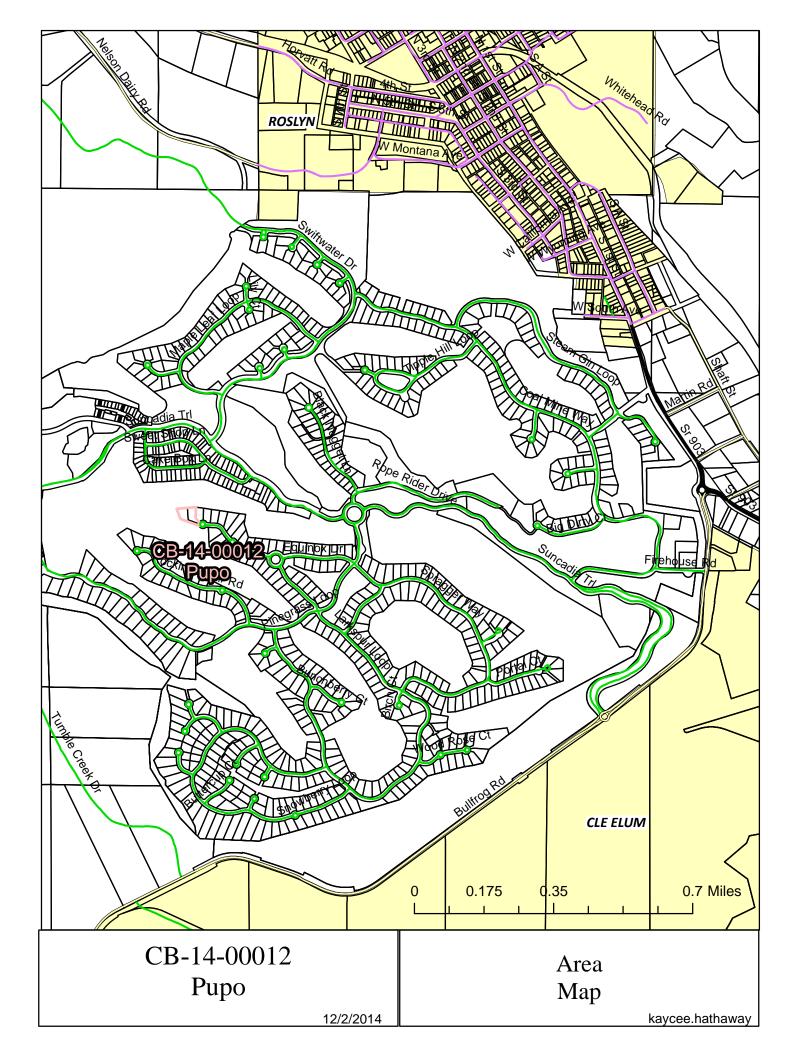
Tuesday, December 02, 2014	
Application File Number CB-14-00012	
Planner Kaycee Hathaway	
Is SEPA required Yes No	
Is Parcel History required? Ves Vo	
What is the Zoning? MPR - Suncadia	
Is Project inside a Fire District? Yes No	
If so, which one? Fire District 7	4
Is the project inside an Irrigation District? \Box Yes \checkmark No	
If so, which one?	
Does project have Irrigation Approval? 🗌 Yes 🔽 No	
Which School District? Cle Elum-Roslyn	
Is the project inside a UGA? \Box Yes \checkmark No	
If so which one?	
Is there FIRM floodplain on the project's parcel? \Box Yes \checkmark No	
If so which zone?	
What is the FIRM Panel Number?	
Is the Project parcel in the Floodway? $igvee extsf{Y}$ Yes $igvee extsf{No}$ No	
Does the project parcel contain a shoreline of the State? \Box Yes \checkmark No	
If so what is the Water Body?	
What is the designation?	
Does the project parcel contain a Classified Stream? \Box Yes \checkmark No	
If so what is the Classification?	
Does the project parcel contain a wetland? \Box Yes \checkmark No	
If so what type is it?	
Does the project parcel intersect a PHS designation? $igvee ext{Yes}$ $igvee$ No	
If so, what is the Site Name? DOMERIE FLATS ELK WINTER CONCENTRATION AREA	
Is there hazardous slope in the project parcel? \Box Yes \checkmark No	
If so, what type?	

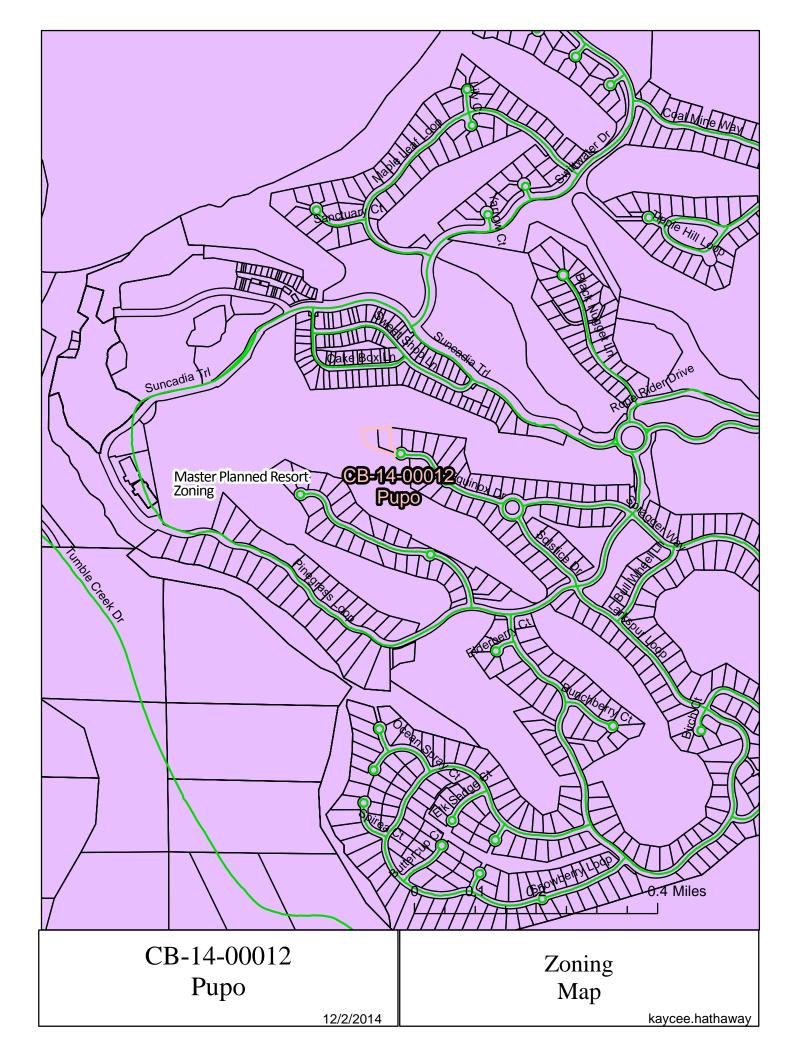
Does the project parcel abut a DOT road? \Box Yes \checkmark No
If so, which one?
Does the project parcel abut a Forest Service road? Yes Yo
If so, which one?
Does the project parcel intersect an Airport overlay zone ? \Box Yes \checkmark No
If so, which Zone is it in?
Does the project parcel intersect a BPA right of way or line? \Box Yes \checkmark No
If so, which one?
Is the project parcel in or near a Mineral Resource Land? \Box Yes \checkmark No
If so, which one?
Is the project parcel in or near a DNR Landslide area? $\$ Yes \checkmark No
If so, which one?
Is the project parcel in or near a Coal Mine area? $\hfill Yes$ $\hfill Yes$ No
What is the Seismic Designation? D1
Does the Project Application have a Title Report Attached? \Box
Does the Project Application have a Recorded Survey Attached? \Box
Have the Current Years Taxes been paid? \square

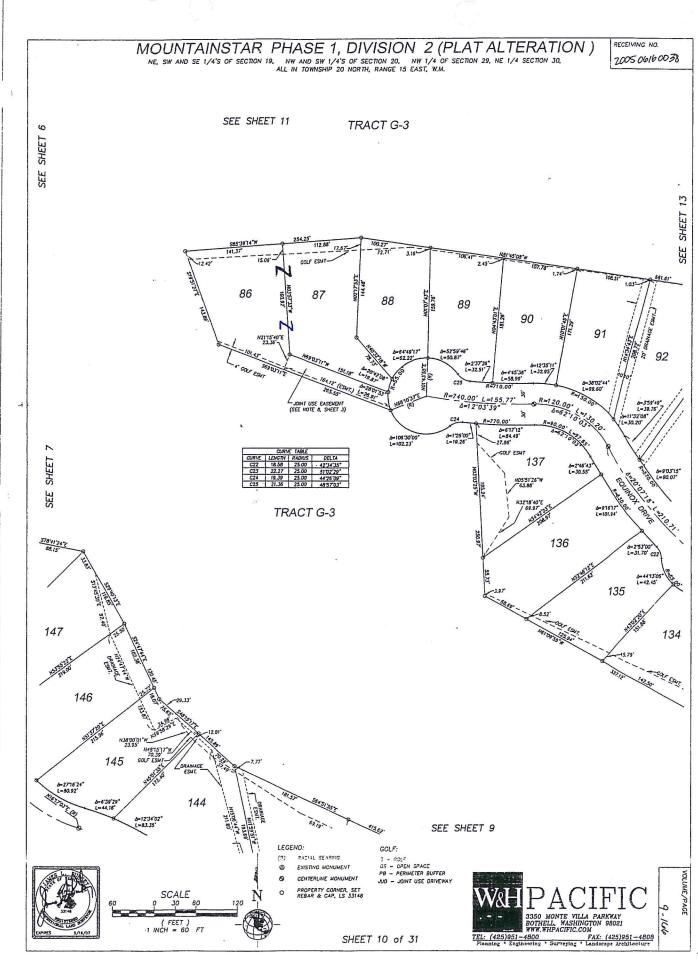












q-16tr



FRANK D. AND ELAINE S. PUPO COMBINED PARCEL DESCRIPTION

LOT 86, OF MOUNTAINSTAR PHASE 1, DIVISION 2 (PLAT ALTERATION), IN THE COUNTY OF KITTITAS, STATE OF WASHINGTON, AS PER PLAT THEREOF RECORDED IN BOOK 9 OF PLATS, PAGES 157 THROUGH 187, ALTERING PLAT ORIGINALLY RECORDED IN BOOK 9 OF PLATS, PAGES 8 THROUGH 38, RECORDS OF SAID COUNTY.

AND

LOT 87, OF MOUNTAINSTAR PHASE 1, DIVISION 2 (PLAT ALTERATION), IN THE COUNTY OF KITTITAS, STATE OF WASHINGTON, AS PER PLAT THEREOF RECORDED IN BOOK 9 OF PLATS, PAGES 157 THROUGH 187, ALTERING PLAT ORIGINALLY RECORDED IN BOOK 9 OF PLATS, PAGES 8 THROUGH 38, RECORDS OF SAID COUNTY.



KITTITAS COUNTY COMMUNITY JEVELOPMENT SERVICES



"Building Partnerships - Building Communities"

411 N. Ruby St., Suite 2, Ellensburg, WA 98926 CDS@CO.KITTITAS.WA.US Office (509) 962-7506 Fax (509) 962-7682

PARCEL COMBINATION APPLICATION

(The process of combining two or more parcels, per KCC Title 16)

Please type or print clearly in ink. Attach additional sheets as necessary. Pursuant to KCC 15A.03.040, a complete application is determined within 28 days of receipt of the application submittal packet and fee. The following items must be attached to the application packet.

REQUIRED ATTACHMENTS

Note: a separate application must be filed for each combination request.

- Unified Site Plan of existing lot lines and proposed lot lines with distances of all existing structures, access points, well heads and septic drainfields.
- □ Signatures of all property owners.
- Legal descriptions of the proposed lots.
- Project narrative description including at minimum the following information: project size, location, water supply; sewage disposal and all qualitative features of the proposal; include every element of the proposal in the description.
 - □ SEPA Checklist (if not exempt per KCC 15.04 or WAC 197-11-800)
 - o <u>Please pick up a copy of the SEPA Checklist if required</u>)


OPTIONAL ATTACHMENTS

- An original survey of the current lot lines. (Please do not submit a new survey of the proposed adjusted or new parcels until after preliminary approval has been issued.)
- Assessor Compas Information about the parcels.

APPLICATION FEE:

\$50.00 Community Development Services\$50.00 Total fees due for this application (Check made payable to KCCDS)

FOR STAFF USE ONLY



COMMUNITY PLANNING • BUILDING INSPECTION • PLAN REVIEW • ADMINISTRATION • PERMIT SERVICES • CODE ENFORCEMENT • FIRE INVESTIGATION

GENERAL APPLICATION INFORMATION

1.	Name, mailing address and day phone of land owner(s) of record: Landowner(s) signature(s) required on application form.			
	Name:	FRANK PUPO		

	Mailing Address:	2511 5TH STREET NW		
	City/State/ZIP:	GIG HARBOR, WA 98335	17	
	Day Time Phone:	253-606-2365		
	Email Address:	fpupo@associatedpetroleum.com	e.	
2.		and day phone of authorized agent, if different from land ndicated, then the authorized agent's signature is required for		
	Agent Name:			
	Mailing Address:			
.4.1	City/State/ZIP:	· · ·		
	Day Time Phone:			
	Email Address:			
3.	Name, mailing address a If different than land owned	nd day phone of other contact person er or authorized agent.		
	Name:	Dustin Pierce		
	Mailing Address:	108 E 2nd ST		
	City/State/ZIP:	Cle Elum, WA 98922		
	Day Time Phone:	509-674-7433		
	Email Address:	dpierce@encompasses.net		
4.	Street address of proper	ty:		
	Address:	701 and 703 Equinox Dr.		
	City/State/ZIP:	Cle Elum, WA 98922		
5.	Legal description of prop See attached.	perty (attach additional sheets as necessary):		
6.	Tax parcel numbers: <u>19964 and 19965</u>			
7.	Property size: 0.48 AC. and 0.52 AC. (acres)			
8.	Land Use Information:	,		
	Zoning: Master Planned		hRecr <u>eation</u>	

9.

Х

Existing and Proposed Lot Information:

Original Parcel Numbers & Acreage			New Acreage (1 parcel number per line)			
			(Survey Vol,	Pg)		
19964, 0.52			1.0 AC.			
19965, 0.48	AC.					
				e		
1 <u></u>						
APPLICANT IS:	Owner	PURCHASE	RLES	SEE	OTHER	

AUTHORIZATION

10. Application is hereby made for permit(s) to authorize the activities described herein. I certify that I am familiar with the information contained in this application, and that to the best of my knowledge and belief such information is true, complete, and accurate. I further certify that I possess the authority to undertake the proposed activities. I hereby grant to the agencies to which this application is made, the right to enter the above-described location to inspect the proposed and or completed work.

All correspondence and notices will be transmitted to the Land Owner of Record and copies sent to the authorized agent or contact person, as applicable.

Signature of Authorized Agent: (REQUIRED if indicated on application)

Date:

Signature of Land Owner of Record (Required for application submittal):

Date:

1775906 attached 10.27-14

Treasurer's Office Review

Tax Status:

Ву: __

Date:

Kittitas County Treasurer's Office

06/25/2014 04:12:37 PM 201406250028 \$73.00 Page:1 of 2 Warranty Deed AMT Page:1 of 2 Kittitas County Auditor

Amount

Affidavit No.

Date

Bv

RE EXCISE TAX PAID

KITTITAS COUNTY TREASURER

4

BBUMP

05.00

When recorded return to:

Frank D Pupo, Jr. and Elaine S Pupo 2511 5th st NE Gig Harbor, WA 98335

Filed for at the request of: AMERITITLE

Escrow No. CL-120336

STATUTORY WARRANTY DEED AMT \$73-

THE GRANTOR(S) Michael Ferreira and Teresa Ferreira, husband and wife for and in consideration of Ten and no/100 Dollars (\$10.00) and other valuable consideration in hand paid, conveys, and warrants to Frank D Pupo, Jr. and Elaine S Pupo, husband and wife the following described real estate, situated in the County of Kittitas, State of Washington:

Lot 86, of MOUNTAINSTAR PHASE 1, DIVISION 2 (Plat Alteration), in the County of Kittitas, State of Washington, as per plat thereof recorded in Book 9 of Plats, pages 157 through 187, altering plat originally recorded in Book 9 of Plats, pages 8 through 38, records of said County.

This conveyance is subject to all those items of record, if any, as of the date of this deed and those shown below, if any:

Tax Parcel Number(s): 20.15,19050.0086 (19964)

Dated erreira

WASWD-EM

LPB 10-05() Page 1 of 2 Statutory Warranty Deed -- signature/notary page Escrow No. CL-120336

State of Washington

County of Pierce


On this day personally appeared before me Michael Ferreira and Teresa Ferreira to me known to be the individuals described in and who executed the within and foregoing instrument, and acknowledged that they signed the same as their free and voluntary act and deed, for the uses and purposes therein mentioned.

GIVEN under my hand official seal this <u>24</u> day of <u>June</u>, 2014.

un

Printed Name: PAMITANT BUSH Notary Public in and for the State of Washington residing at <u>Fircrost</u>

My appointment expire



WASWD-EM

LPB 10-05() Page 2 of 2

201406250028 Page:1 of 2

05.00

TREASURER

RE EXCISE TAX PAID

0

KITTITAS COUNTY

BBUIN

Warranty Deed AMT Page:1 o Kittitas County Auditor

Amount

Affidavit No.

Date

Βv

06/25/2014 04:12:37 PM

\$73.00

When recorded return to:

Frank D Pupo, Jr. and Elaine S Pupo 2511 5th st NE Gig Harbor, WA 98335

Filed for at the request of: AMERITITLE

Escrow No. CL-120336

STATUTORY WARRANTY DEED AMT \$73-

THE GRANTOR(S) Michael Ferreira and Teresa Ferreira, husband and wife for and in consideration of Ten and no/100 Dollars (\$10.00) and other valuable consideration in hand paid, conveys, and warrants to Frank D Pupo, Jr. and Elaine S Pupo, husband and wife the following described real estate, situated in the County of Kittitas, State of Washington:

Lot 86, of MOUNTAINSTAR PHASE 1, DIVISION 2 (Plat Alteration), in the County of Kittitas, State of Washington, as per plat thereof recorded in Book 9 of Plats, pages 157 through 187, altering plat originally recorded in Book 9 of Plats, pages 8 through 38, records of said County.

This conveyance is subject to all those items of record, if any, as of the date of this deed and those shown below, if any:

Tax Parcel Number(s): 20.15.19050.0086 (19964)

Dated erreira

WASWD-EM

LPB 10-05() Page 1 of 2 Statutory Warranty Deed - signature/notary page Escrow No. CL-120336

State of Washington

County of Pierce


On this day personally appeared before me Michael Ferreira and Teresa Ferreira to me known to be the individuals described in and who executed the within and foregoing instrument, and acknowledged that they signed the same as their free and voluntary act and deed, for the uses and purposes therein mentioned.

GIVEN under my hand official seal this $\frac{24}{24}$ day of $\frac{24}{24}$

2014. June

Printed Name: PAMALA J BUSA Notary Public in and for the State of Washington residing at Firch St

My appointment expire 015



LPB 10-05() Page 2 of 2

201406250028 Page:1 of 2

RE EXCISE TAX PAID

KITTITAS COUNTY TREASURER

4

BBUN

Amount

Affidavit No.

Date

Βv

20105.00



06/25/2014 04:12:37 PM

\$73.00

When recorded return to:

Frank D Pupo, Jr. and Elaine S Pupo 2511 5th st NE Gig Harbor, WA 98335

Filed for at the request of: AMERITITLE

Escrow No. CL-120336

STATUTORY WARRANTY DEED AMT \$73-

THE GRANTOR(S) Michael Ferreira and Teresa Ferreira, husband and wife for and in consideration of Ten and no/100 Dollars (\$10.00) and other valuable consideration in hand paid, conveys, and warrants to Frank D Pupo, Jr. and Elaine S Pupo, husband and wife the following described real estate, situated in the County of Kittitas, State of Washington:

Lot 86, of MOUNTAINSTAR PHASE 1, DIVISION 2 (Plat Alteration), in the County of Kittitas, State of Washington, as per plat thereof recorded in Book 9 of Plats, pages 157 through 187, altering plat originally recorded in Book 9 of Plats, pages 8 through 38, records of said County.

This conveyance is subject to all those items of record, if any, as of the date of this deed and those shown below, if any:

Tax Parcel Number(s): 20.15.19050.0086 (19964)

Dated: erreira

WASWD-EM

LPB 10-05() Page 1 of 2 Statutory Warranty Deed -- signature/notary page Escrow No. CL-120336

State of Washington

County of Pierce

On this day personally appeared before me Michael Ferreira and Teresa Ferreira to me known to be the individuals described in and who executed the within and foregoing instrument, and acknowledged that they signed the same as their free and voluntary act and deed, for the uses and purposes therein mentioned.

GIVEN under my hand official seal this <u>24</u> day of <u>June</u>, 2014.

Lini

Printed Name: PAMALA J TBUSH Notary Public in and for the State of Washington residing at Firch St

My appointment expire 015



07/31/2014 04:11:25 PM 201407310062 \$72.00 Page:1 of 1 Marranty Buditor Kittitas County Ruditor

When recorded return to: Frank D Pupo Jr. and Elaine S Pupo 2511 5th Street NW Gig Harbor, WA 98335 RE EXCISE TAX PAID Amount <u>\$2404.00</u> Date <u>504.00</u> Affidavit No. <u>2014-1255</u> KITTITAS COUNTY TREASURER By BBWMWSFULLOV

Order No.: 16794AM

STATUTORY WARRANTY DEED AMT-16794Am \$72-

THE GRANTOR(S) Rosemary W. Peterson, an unmarried woman

for and in consideration of Ten and no/100 Dollars (\$10.00) and other valuable consideration

in hand paid, conveys, and warrants to Frank D Pupo Jr. and Elaine S Pupo, husband and wife,

the following described real estate, situated in the County of Kittitas, State of Washington:

Lot 87, of MOUNTAINSTAR PHASE 1, DIVISION 2 (Plat Alteration), in the County of Kittitas, State of Washington, as per plat thereof recorded in Book 9 of Plats, pages 157 through 187, altering plat originally recorded in Book 9 of Plats, pages 8 through 38, records of said County.

Subject to: Current Year Taxes, conditions, covenants, restrictions, reservations, easements, rights and rights of way, apparent or of record.

Tax Parcel Number(s):

20-15-19050-0087 (19965)

Dated: 7.30-1 ore

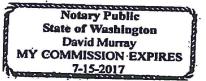
Rosemary W Peterson

State of Washington } ss County of King}

On this <u>35</u> day of July, 2014, before me, <u>David Murray</u>, a Notary Public in and for said state, personally appeared Rosemary W Peterson, known or identified to me to be the person(s) whose name(s) is/are subscribed to the within Instrument and acknowledged to me that he/she/they executed same.

IN WITNESS WHEREOF, I have hereunto set my hand and affixed my official seal the day and year in this certificate first above written.

Notary Public for the State of Washington Residing at: ______ Commission Expires: 7-15-17





KITTITAS COUNTY PERMIT CENTER 411 N. RUBY STREET, ELLENSBURG, WA 98926

RECEIPT NO.: 00023770

COMMUNITY DEVELOPMENT SERVICES (509) 962-7506		PUBLIC HEALTH DEPARTMENT (509) 962-7698		DEPARTMENT OF PUBLIC WORKS (509) 962-7523	
Account name: 029346		Date: 11/19/2014			
Applicant:	PUPO, F	RANK D ETUX			
Туре:	check	# 5906			
Permit Number		Fee Descrip	otion		Amount
CB-14-00012		PARCEL CC	MBINATION		50.00
				Total:	50.00